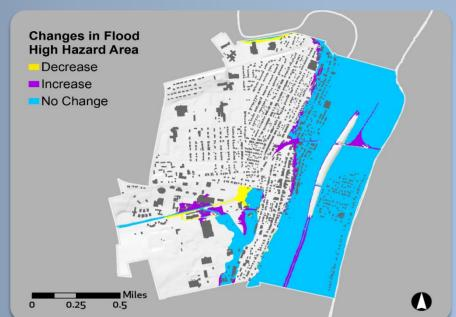


Borough of Selinsgrove/Snyder County, PA

KNOW YOUR RISK (The information presented below are estimates as of June 2020. ¹ Flood Insurance Rate Map. ² Since 1978.)

* The updated flood high hazard area refers to the preliminary 1%-annual-chance floodplain inside the study area, and the effective 1%-annual-chance floodplain outside the study area.





5/4/1973 Initial FIRM¹ date

11/16/2007 Effective FIRM date





132

Flood insurance policies in force

Policies in the effective flood high hazard area

Flood-related countywide



Estimated structures in the community

460

Estimated structures in the updated flood high hazard area*

Estimated structures newly mapped in

structures newly mapped out

+48

Estimated

-8



7%

Of the population is in the preliminary flood high hazard area



Of households spend 30% or more of their income on housing



Paid claims outside of the effective flood high hazard area²



\$4.7M

Repetitive Loss (RL) paid losses²

> **183** RL properties²

presidential disaster declarations

KEEPING COMMUNITIES INFORMED: Your Risk MAP Timeline

YOU ARE HERE



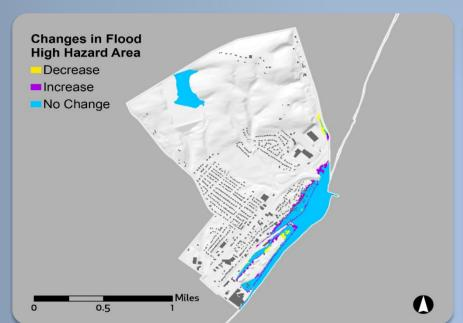
and Outreach Meeting



Borough of Shamokin Dam/snyder County, PA

KNOW YOUR RISK (The information presented below are estimates as of June 2020. ¹Flood Insurance Rate Map. ²Since 1978.)

* The updated flood high hazard area refers to the preliminary 1%-annual-chance floodplain inside the study area, and the effective 1%-annual-chance floodplain outside the study area.





Paid claims outside of

the effective flood high

hazard area²







Flood insurance policies in force

Policies in the effective flood high hazard area



presidential disaster



760

Estimated structures in the community

Estimated structures in the updated flood high hazard area*

Estimated structures newly mapped in

structures newly mapped out

Estimated

+13

-()

KEEPING COMMUNITIES INFORMED: Your Risk MAP Timeline

26%

Of households spend

30% or more of their

income on housing

YOU ARE HERE



2%

Of the population is in

the preliminary flood

high hazard area



Township of Chapman/Snyder County, PA

KNOW YOUR RISK (The information presented below are estimates as of June 2020. ¹ Flood Insurance Rate Map. ² Since 1978.)

* The updated flood high hazard area refers to the preliminary 1%-annual-chance floodplain inside the study area, and the effective 1%-annual-chance floodplain outside the study area.
















Estimated structures in the community

Estimated structures in the updated flood high hazard area*

Estimated structures newly mapped in

Estimated structures newly mapped out

+19

3%

Of the population is in the preliminary flood high hazard area



Of households spend 30% or more of their income on housing







KEEPING COMMUNITIES INFORMED: Your Risk MAP Timeline

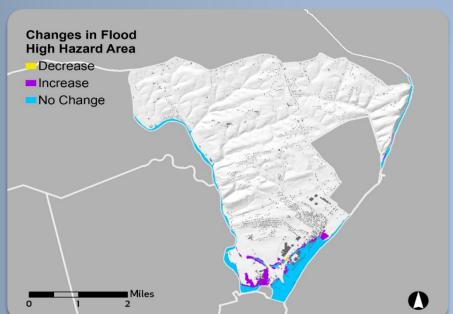




Township of Monroe/Snyder County, PA

KNOW YOUR RISK (The information presented below are estimates as of June 2020. ¹Flood Insurance Rate Map. ² Since 1978.)

* The updated flood high hazard area refers to the preliminary 1%-annual-chance floodplain inside the study area, and the effective 1%-annual-chance floodplain outside the study area.





2/2/1977 Initial FIRM¹ date

11/16/2007 Effective FIRM date





Flood insurance policies in force

40

Policies in the effective flood high hazard area



Estimated structures in the community

245

Estimated structures in the updated flood high hazard area*

Estimated structures newly mapped in

newly mapped out

+72

Estimated structures



5%

Of the population is in the preliminary flood high hazard area



Of households spend 30% or more of their income on housing



Paid claims outside of the effective flood high hazard area²





presidential disaster declarations

KEEPING COMMUNITIES INFORMED: Your Risk MAP Timeline

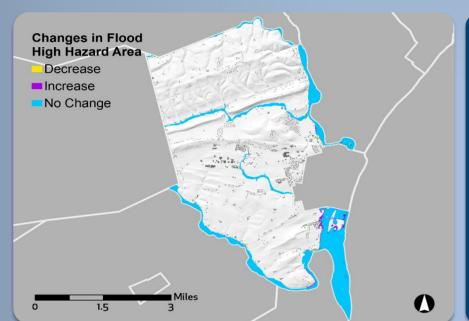




Township of Penn/Snyder County, PA

KNOW YOUR RISK (The information presented below are estimates as of June 2020. ¹ Flood Insurance Rate Map. ² Since 1978.)

* The updated flood high hazard area refers to the preliminary 1%-annual-chance floodplain inside the study area, and the effective 1%-annual-chance floodplain outside the study area.





9/16/1982 Initial FIRM1 date

11/16/2007 Effective FIRM date





Flood insurance policies in force

Policies in the effective flood high hazard area



Estimated structures in the community

165

Estimated structures in the updated flood high hazard area*

Estimated structures newly mapped in

structures newly

+39

Estimated mapped out



2%

Of the population is in the preliminary flood high hazard area



24%

Of households spend 30% or more of their income on housing



Paid claims outside of the effective flood high hazard area²



RL properties²



presidential disaster declarations

KEEPING COMMUNITIES INFORMED: Your Risk MAP Timeline

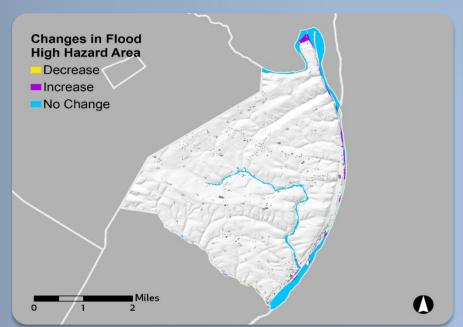




Township of Union/Snyder County, PA

KNOW YOUR RISK (The information presented below are estimates as of June 2020. ¹ Flood Insurance Rate Map. ² Since 1978.)

* The updated flood high hazard area refers to the preliminary 1%-annual-chance floodplain inside the study area, and the effective 1%-annual-chance floodplain outside the study area.

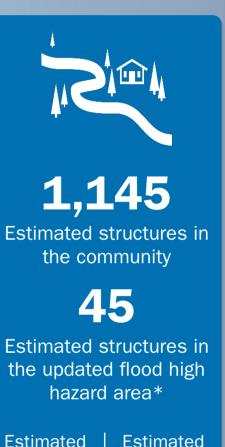














Of the population is in the preliminary flood high hazard area



Of households spend 30% or more of their income on housing



Effective FIRM date

Paid claims outside of the effective flood high hazard area²



RL properties²

Estimated structures newly mapped out

+20

structures

newly

mapped in

KEEPING COMMUNITIES INFORMED: Your Risk MAP Timeline

