Borough of Herndon/Northumberland County, PA KNOW YOUR RISK (The information presented below are estimates as of June 2020. ¹ Flood Insurance Rate Map. ² Since 1978.)

* The updated flood high hazard area refers to the preliminary 1%-annual-chance floodplain inside the study area, and the effective 1%-annual-chance floodplain outside the study area.





Flood Risk Review Meeting

Preliminary Map Issuance

Community Coordination and Outreach Meeting

Appeal Period







Estimated structures in the community



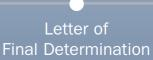
Estimated structures in the updated flood high hazard area*

Estimated structures newly mapped in

+16

Estimated structures newly mapped out

-1



Borough of Northumberland/Northumberland County, PA KNOW YOUR RISK (The information presented below are estimates as of June 2020. ¹ Flood Insurance Rate Map. ² Since 1978.)

* The updated flood high hazard area refers to the preliminary 1%-annual-chance floodplain inside the study area, and the effective 1%-annual-chance floodplain outside the study area.





Flood Risk Review Meeting

Preliminary Map Issuance

Community Coordination and Outreach Meeting

Appeal Period





Estimated structures in the community



Estimated structures in the updated flood high hazard area*

Estimated structures newly mapped in

+2

Estimated structures newly mapped out



Letter of Final Determination

Borough of Riverside/Northumberland County, PA KNOW YOUR RISK (The information presented below are estimates as of June 2020. ¹ Flood Insurance Rate Map. ² Since 1978.)

* The updated flood high hazard area refers to the preliminary 1%-annual-chance floodplain inside the study area, and the effective 1%-annual-chance floodplain outside the study area.





Flood Risk Review Meeting

Preliminary Map Issuance

Community Coordination and Outreach Meeting

Appeal Period





1,090

Estimated structures in the community



Estimated structures in the updated flood high hazard area*

Estimated structures newly mapped in

+1.1

Estimated structures newly mapped out



Letter of Final Determination

City of Sunbury/Northumberland County, PA KNOW YOUR RISK (The information presented below are estimates as of June 2020. ¹ Flood Insurance Rate Map. ² Since 1978.)

* The updated flood high hazard area refers to the preliminary 1%-annual-chance floodplain inside the study area, and the effective 1%-annual-chance floodplain outside the study area.





Flood Risk Review Meeting

Preliminary Map Issuance

Community Coordination and Outreach Meeting

Appeal Period







Estimated structures in the community



Estimated structures in the updated flood high hazard area*

Estimated structures newly mapped in

+1

Estimated structures newly mapped out



Letter of Final Determination

Township of Jackson/Northumberland County, PA KNOW YOUR RISK (The information presented below are estimates as of June 2020. ¹ Flood Insurance Rate Map. ² Since 1978.)

* The updated flood high hazard area refers to the preliminary 1%-annual-chance floodplain inside the study area, and the effective 1%-annual-chance floodplain outside the study area.





Flood Risk Review Meeting

Preliminary Map Issuance

Community Coordination and Outreach Meeting

Appeal Period







Estimated structures in the community



Estimated structures in the updated flood high hazard area*

Estimated structures newly mapped in

+8

structures newly mapped out



Estimated

Letter of Final Determination

Township of Lower Augusta/Northumberland County, PA KNOW YOUR RISK (The information presented below are estimates as of June 2020. ¹ Flood Insurance Rate Map. ² Since 1978.)

* The updated flood high hazard area refers to the preliminary 1%-annual-chance floodplain inside the study area, and the effective 1%-annual-chance floodplain outside the study area.



Discovery Meeting

Flood Risk Review Meeting

Preliminary Map Issuance

Community Coordination and Outreach Meeting

Appeal Period







Estimated structures in the community



Estimated structures in the updated flood high hazard area*

Estimated structures newly mapped in

+9

Estimated structures newly mapped out



Letter of Final Determination

Township of Lower Mahanoy/Northumberland County, PA KNOW YOUR RISK (The information presented below are estimates as of June 2020. ¹ Flood Insurance Rate Map. ² Since 1978.)

* The updated flood high hazard area refers to the preliminary 1%-annual-chance floodplain inside the study area, and the effective 1%-annual-chance floodplain outside the study area.





Flood Risk Review Meeting

Preliminary Map Issuance

Community Coordination and Outreach Meeting

Appeal Period







Estimated structures in the community




Estimated structures in the updated flood high hazard area*

Estimated structures newly mapped in

+22

Estimated structures newly mapped out





Township of Point/Northumberland County, PA KNOW YOUR RISK (The information presented below are estimates as of June 2020. ¹ Flood Insurance Rate Map. ² Since 1978.)

* The updated flood high hazard area refers to the preliminary 1%-annual-chance floodplain inside the study area, and the effective 1%-annual-chance floodplain outside the study area.





Flood Risk Review Meeting

Preliminary Map Issuance

Community Coordination and Outreach Meeting

Appeal Period







Estimated structures in the community

140

Estimated structures in the updated flood high hazard area*

Estimated structures newly mapped in

+0

Estimated structures newly mapped out



Letter of Final Determination

Township of Rush/Northumberland County, PA KNOW YOUR RISK (The information presented below are estimates as of June 2020. ¹ Flood Insurance Rate Map. ² Since 1978.)

* The updated flood high hazard area refers to the preliminary 1%-annual-chance floodplain inside the study area, and the effective 1%-annual-chance floodplain outside the study area.





Flood Risk Review Meeting

Preliminary Map Issuance

Community Coordination and Outreach Meeting

Appeal Period





1,065

Estimated structures in the community



Estimated structures in the updated flood high hazard area*

Estimated structures newly mapped in

+4

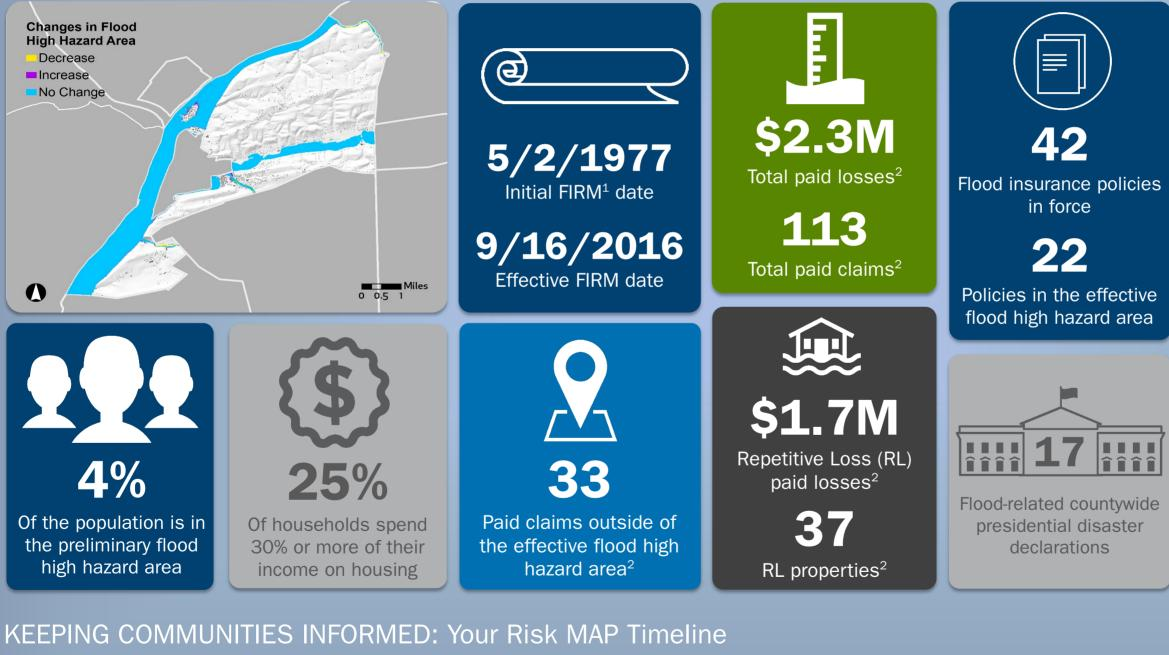
Estimated structures newly mapped out



Letter of Final Determination

Township of Upper Augusta/Northumberland County, PA KNOW YOUR RISK (The information presented below are estimates as of June 2020. ¹ Flood Insurance Rate Map. ² Since 1978.)

* The updated flood high hazard area refers to the preliminary 1%-annual-chance floodplain inside the study area, and the effective 1%-annual-chance floodplain outside the study area.





Flood Risk Review Meeting

Preliminary Map Issuance

Community Coordination and Outreach Meeting

YOU ARE HERE

Appeal Period







Estimated structures in the community



Estimated structures in the updated flood high hazard area*

Estimated structures newly mapped in

+28

Estimated structures newly mapped out

-13

