### Borough of Athens/Bradford County, PA KNOW YOUR RISK (The information presented below are estimates as of June 2020. <sup>1</sup> Flood Insurance Rate Map. <sup>2</sup> Since 1978.)

\* The updated flood high hazard area refers to the preliminary 1%-annual-chance floodplain inside the study area, and the effective 1%-annual-chance floodplain outside the study area.



Discovery Meeting

Flood Risk Review Meeting

Preliminary Map Issuance

Community Coordination & Outreach Meeting

Appeal Period







Estimated structures in the community

#### 390

Estimated structures in the preliminary flood high hazard area

Estimated structures newly mapped in

+111

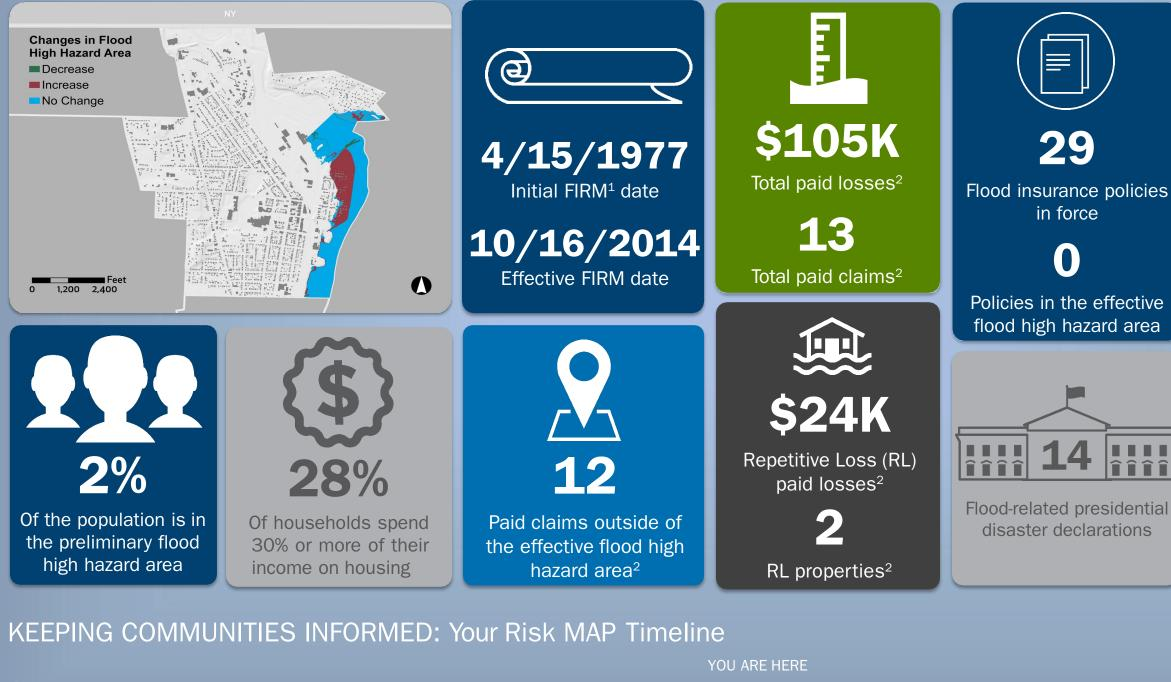
**Fstimated** structures newly mapped out



Letter of Final Determination

# Borough of Sayre/Bradford County, PA KNOW YOUR RISK (The information presented below are estimates as of June 2020. <sup>1</sup> Flood Insurance Rate Map. <sup>2</sup> Since 1978.)

\* The updated flood high hazard area refers to the preliminary 1%-annual-chance floodplain inside the study area, and the effective 1%-annual-chance floodplain outside the study area.



Discovery Meeting

Flood Risk Review Meeting

Preliminary Map Issuance

Community Coordination & Outreach Meeting

Appeal Period

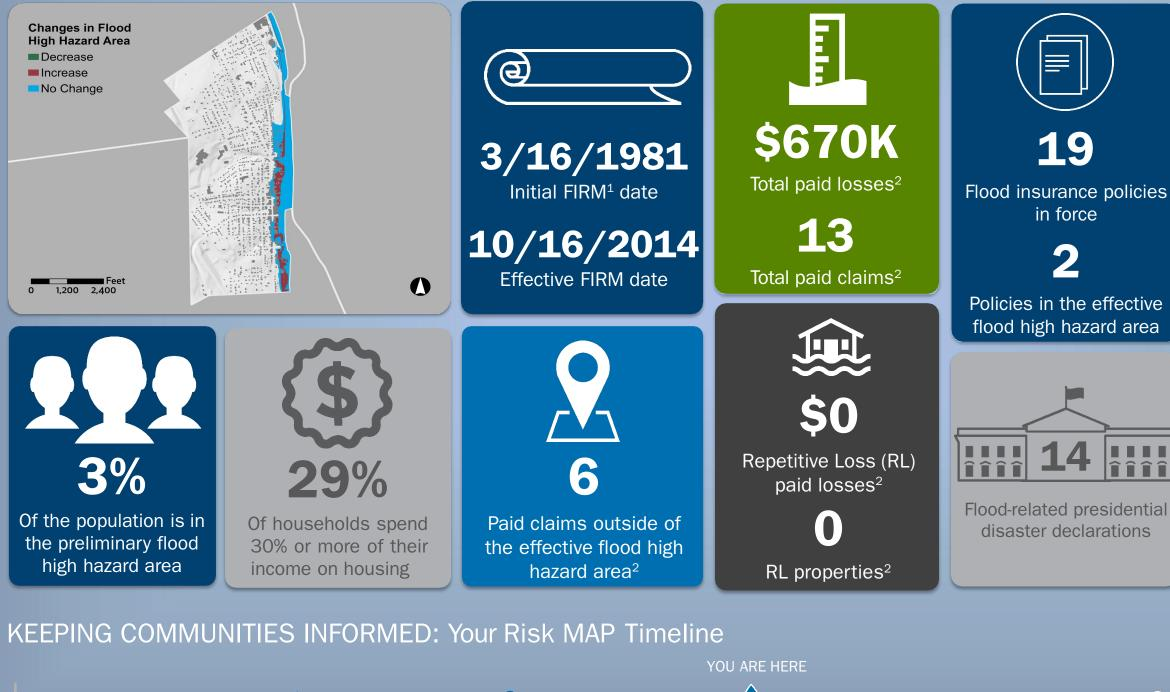


2,928 Estimated structures in the community 75 Estimated structures in the preliminary flood high hazard area **Fstimated** Estimated structures structures newly newly mapped in mapped out +70\_()

Letter of Final Determination

## Borough of Towanda/Bradford County, PA KNOW YOUR RISK (The information presented below are estimates as of June 2020. <sup>1</sup> Flood Insurance Rate Map. <sup>2</sup> Since 1978.)

\* The updated flood high hazard area refers to the preliminary 1%-annual-chance floodplain inside the study area, and the effective 1%-annual-chance floodplain outside the study area.



Discovery Meeting

Flood Risk Review Meeting

Preliminary Map Issuance

Community Coordination & Outreach Meeting

Appeal Period



1,381 Estimated structures in the community 63 Estimated structures in the preliminary flood high hazard area **Fstimated** Estimated structures structures newly newly mapped in mapped out +39\_()

Letter of Final Determination

## Borough of Wyalusing/Bradford County, PA KNOW YOUR RISK (The information presented below are estimates as of June 2020. <sup>1</sup> Flood Insurance Rate Map. <sup>2</sup> Since 1978.)

\* The updated flood high hazard area refers to the preliminary 1%-annual-chance floodplain inside the study area, and the effective 1%-annual-chance floodplain outside the study area.



Discovery Meeting

Flood Risk Review Meeting Preliminary Map Issuance Community Coordination & Outreach Meeting

Appeal Period



345 Estimated structures in the community Estimated structures in the preliminary flood high hazard area **Fstimated** Estimated structures structures newly newly mapped in mapped out +1

Letter of

# Township of Asylum/Bradford County, PA KNOW YOUR RISK (The information presented below are estimates as of June 2020. <sup>1</sup> Flood Insurance Rate Map. <sup>2</sup> Since 1978.)

\* The updated flood high hazard area refers to the preliminary 1%-annual-chance floodplain inside the study area, and the effective 1%-annual-chance floodplain outside the study area.



Discovery Meeting

Flood Risk Review Meeting

Preliminary Map Issuance

Community Coordination & Outreach Meeting

Appeal Period







Estimated structures in the community



Estimated structures in the preliminary flood high hazard area

Estimated structures newly mapped in

+31

**Fstimated** structures newly mapped out



Letter of Final Determination

#### Township of Athens/Bradford County, PA KNOW YOUR RISK (The information presented below are estimates as of June 2020. <sup>1</sup> Flood Insurance Rate Map. <sup>2</sup> Since 1978.)

\* The updated flood high hazard area refers to the preliminary 1%-annual-chance floodplain inside the study area, and the effective 1%-annual-chance floodplain outside the study area.



Discovery Meeting

Flood Risk Review Meeting

Preliminary Map Issuance

Community Coordination & Outreach Meeting

Appeal Period









Estimated structures in the community

#### 158

Estimated structures in the preliminary flood high hazard area

Estimated structures newly mapped in

+60

**Fstimated** structures newly mapped out



Letter of Final Determination

#### Township of Litchfield/Bradford County, PA KNOW YOUR RISK (The information presented below are estimates as of June 2020. <sup>1</sup> Flood Insurance Rate Map. <sup>2</sup> Since 1978.)

\* The updated flood high hazard area refers to the preliminary 1%-annual-chance floodplain inside the study area, and the effective 1%-annual-chance floodplain outside the study area.

Community Coordination &

Outreach Meeting



Preliminary Map

Issuance

Meeting

Meeting







Estimated structures in the community



Estimated structures in the preliminary flood high hazard area

Estimated structures newly mapped in

+0

**Fstimated** structures newly mapped out

-1



Appeal Period

## Township of North Towanda/Bradford County, PA KNOW YOUR RISK (The information presented below are estimates as of June 2020. <sup>1</sup> Flood Insurance Rate Map. <sup>2</sup> Since 1978.)

\* The updated flood high hazard area refers to the preliminary 1%-annual-chance floodplain inside the study area, and the effective 1%-annual-chance floodplain outside the study area.



Discovery Meeting

Flood Risk Review Meeting

Preliminary Map Issuance

Community Coordination & Outreach Meeting

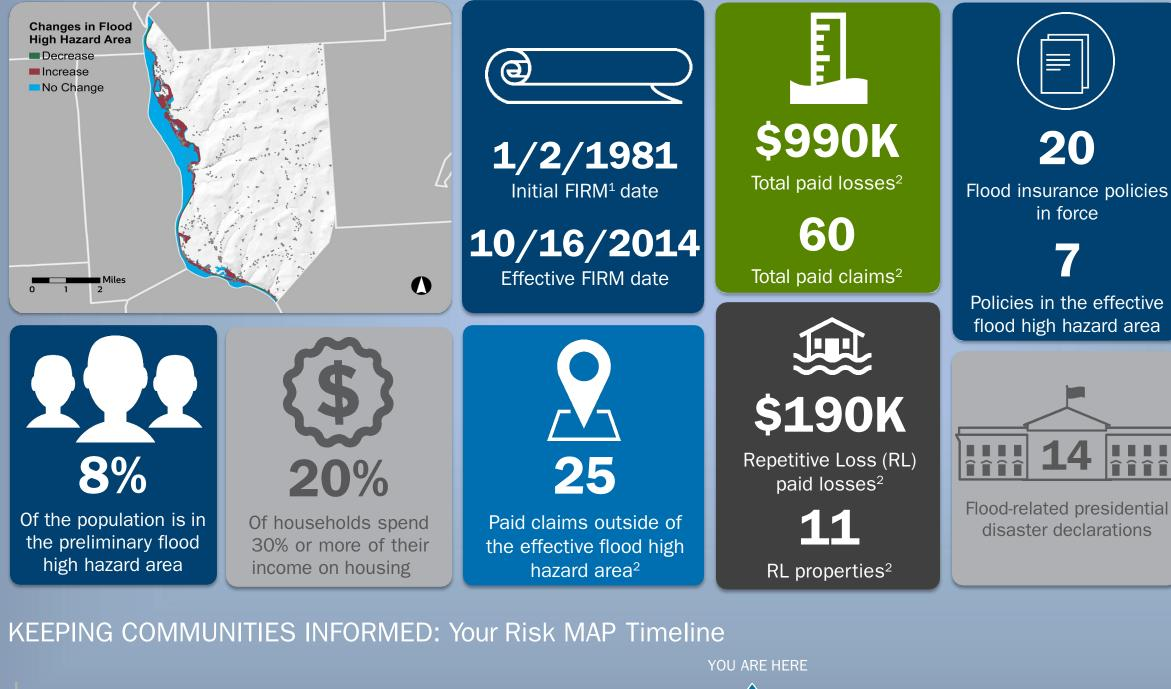
Appeal Period



Letter of Final Determination

#### Township of Sheshequin/Bradford County, PA KNOW YOUR RISK (The information presented below are estimates as of June 2020. <sup>1</sup> Flood Insurance Rate Map. <sup>2</sup> Since 1978.)

\* The updated flood high hazard area refers to the preliminary 1%-annual-chance floodplain inside the study area, and the effective 1%-annual-chance floodplain outside the study area.



Discovery Meeting

Flood Risk Review Meeting

Preliminary Map Issuance

Community Coordination & Outreach Meeting

Appeal Period



+114





Estimated structures in the community



Estimated structures in the preliminary flood high hazard area

Estimated structures newly mapped in

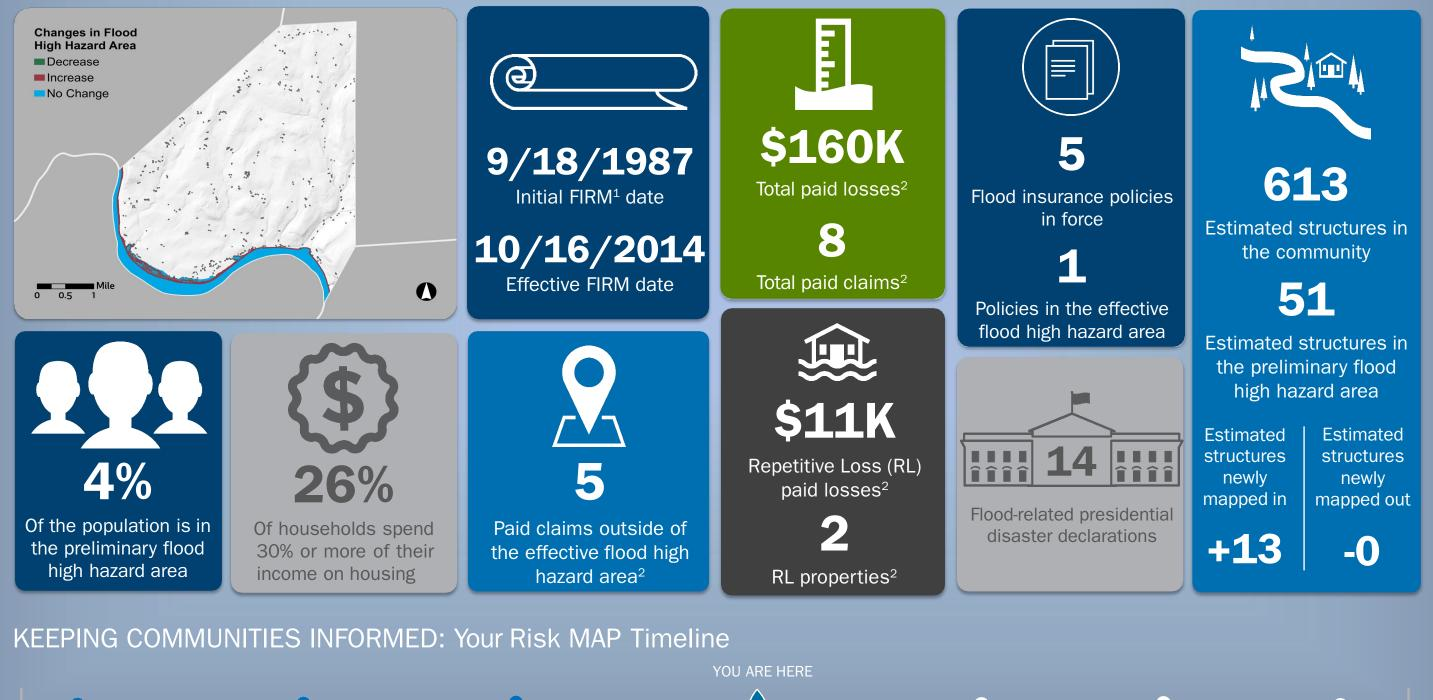
**Fstimated** structures newly mapped out

-1

Letter of Final Determination

## Township of Standing Stone/Bradford County, PA KNOW YOUR RISK (The information presented below are estimates as of June 2020. <sup>1</sup> Flood Insurance Rate Map. <sup>2</sup> Since 1978.)

\* The updated flood high hazard area refers to the preliminary 1%-annual-chance floodplain inside the study area, and the effective 1%-annual-chance floodplain outside the study area.



Discovery Meeting

Flood Risk Review Meeting

Preliminary Map Issuance

Community Coordination & Outreach Meeting

Appeal Period







# Township of Terry/Bradford County, PA KNOW YOUR RISK (The information presented below are estimates as of June 2020. <sup>1</sup> Flood Insurance Rate Map. <sup>2</sup> Since 1978.)

\* The updated flood high hazard area refers to the preliminary 1%-annual-chance floodplain inside the study area, and the effective 1%-annual-chance floodplain outside the study area.

Community Coordination &

Outreach Meeting



Preliminary Map

Issuance

Discovery

Meeting

Flood Risk Review

Meeting







Estimated structures in the community



Estimated structures in the preliminary flood high hazard area

Estimated structures newly mapped in

+0

**Fstimated** structures newly mapped out



Letter of Final Determination

Appeal Period

#### Township of Towanda/Bradford County, PA KNOW YOUR RISK (The information presented below are estimates as of June 2020. 1 Flood Insurance Rate Map. 2 Since 1978.)

\* The updated flood high hazard area refers to the preliminary 1%-annual-chance floodplain inside the study area, and the effective 1%-annual-chance floodplain outside the study area.



Discovery Meeting

Flood Risk Review Meeting

Preliminary Map Issuance

Community Coordination & Outreach Meeting

Appeal Period



879 Estimated structures in the community 18 Estimated structures in the preliminary flood high hazard area **Fstimated** Estimated structures structures newly newly mapped in mapped out +6

Letter of Final Determination

#### Township of Tuscarora/Bradford County, PA KNOW YOUR RISK (The information presented below are estimates as of June 2020. 1 Flood Insurance Rate Map. 2 Since 1978.)

\* The updated flood high hazard area refers to the preliminary 1%-annual-chance floodplain inside the study area, and the effective 1%-annual-chance floodplain outside the study area.





Flood Risk Review Meeting

Preliminary Map Issuance

Community Coordination & Outreach Meeting

Appeal Period



924 Estimated structures in the community Estimated structures in the preliminary flood high hazard area **Fstimated** Estimated structures structures newly newly mapped in mapped out +0

Letter of Final Determination



\* The updated flood high hazard area refers to the preliminary 1%-annual-chance floodplain inside the study area, and the effective 1%-annual-chance floodplain outside the study area.



Discovery Meeting

Flood Risk Review Meeting

Preliminary Map Issuance

Community Coordination & Outreach Meeting

Appeal Period







Estimated structures in the community



Estimated structures in the preliminary flood high hazard area

Estimated structures newly mapped in

+60

**Fstimated** structures newly mapped out



Letter of Final Determination

# Township of Wilmot/Bradford County, PA KNOW YOUR RISK (The information presented below are estimates as of June 2020. <sup>1</sup> Flood Insurance Rate Map. <sup>2</sup> Since 1978.)

\* The updated flood high hazard area refers to the preliminary 1%-annual-chance floodplain inside the study area, and the effective 1%-annual-chance floodplain outside the study area.

Community Coordination &

Outreach Meeting



Preliminary Map

Issuance

Discovery

Meeting

Flood Risk Review

Meeting





Estimated structures in the community

#### 107

Estimated structures in the preliminary flood high hazard area

Estimated structures newly mapped in

+7

**Fstimated** structures newly mapped out



Letter of Final Determination

Appeal Period

### Township of Wyalusing/Bradford County, PA KNOW YOUR RISK (The information presented below are estimates as of June 2020. 1 Flood Insurance Rate Map. 2 Since 1978.)

\* The updated flood high hazard area refers to the preliminary 1%-annual-chance floodplain inside the study area, and the effective 1%-annual-chance floodplain outside the study area.





Flood Risk Review Meeting

Preliminary Map Issuance

Community Coordination & Outreach Meeting

Appeal Period







Estimated structures in the community



Estimated structures in the preliminary flood high hazard area

Estimated structures newly mapped in

+6

**Fstimated** structures newly mapped out



Letter of Final Determination

#### Township of Wysox/Bradford County, PA KNOW YOUR RISK (The information presented below are estimates as of June 2020. 1 Flood Insurance Rate Map. 2 Since 1978.)

\* The updated flood high hazard area refers to the preliminary 1%-annual-chance floodplain inside the study area, and the effective 1%-annual-chance floodplain outside the study area.



Discovery Meeting

Flood Risk Review Meeting

Preliminary Map Issuance

Community Coordination & Outreach Meeting

Appeal Period







Estimated structures in the community



Estimated structures in the preliminary flood high hazard area

Estimated structures newly mapped in

+67

**Fstimated** structures newly mapped out



Letter of Final Determination